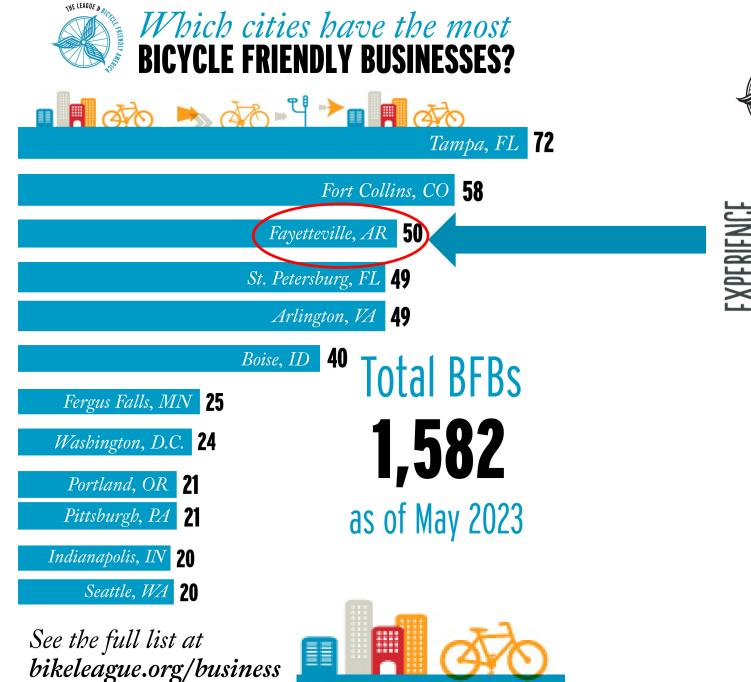


Better Rides & Better Business with the Ride with GPS Tourism Account

Speakers: Alex Gay, Ride with GPS Brannon Pack, Experience Fayetteville

Moderator: Amelia Neptune, League of American Bicyclists July 13, 2023 3pm ET













Better Rides & Better Business with the Ride with GPS Tourism Account

League of American Bicyclists: Bicycle Friendly America

Alex Gay Relationship Manager alex@ridewithgps.com



Ride with GPS: What Is It?

A worldwide community of millions of cyclists creating and sharing great cycling experiences

Plan, edit, and discover routes

Create, import, and modify existing routes. Discover routes from other users. Offline maps and voice navigation

Utilize navigation without cell service to anywhere in the world.

Sync to your device

Add routes to your Wahoo or Garmin, then sync the ride recording back to Ride with GPS. \mathcal{S}

The World's Most Trusted Route Planner

Create routes from scratch using our web and mobile route planner. Edit any other user's routes for yourself. Or import from an existing file.

Leverage global and personal heatmaps.

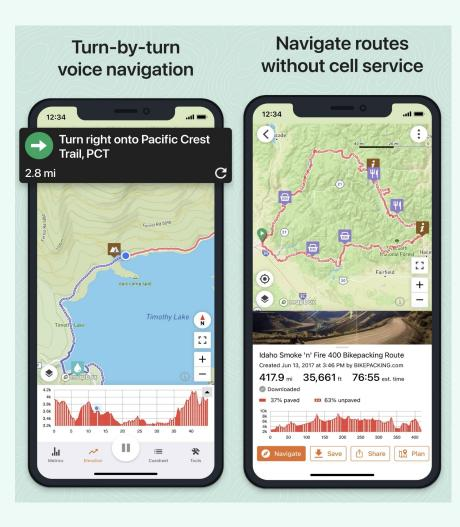
Add details with Points of Interest to highlight local businesses and cycling focused services.





Reliable offline navigation

Provide your locals and visitors the means to follow a route on their own, with the option to add custom cues and points of interest.





Tourism Program

Create and manage your content

Add staff and contractors to create and share routes, Collections, and embeddable maps. Free offline maps and voice navigation

Provide free navigation to your area visitors. No cell service or subscription required. Interactive map embeds

Create robust map embeds for your website. Display routes and points of interest. Customize route links to keep visitors on your website.

Easy content management

Add and remove members as well as their editing capabilities as needed.

Plan and edit routes and points of interest to add to your route, all updated automatically.

Organize routes in Collections by distance, discipline, theme.

All members		✓ Filter by Tag	Member Tag	Member Tags by Keywor						Invit	te members			
0	First name	Last name	Display na	Email	Tags Adm	in 🕞	Route man	Billing ma	Member m	Active		View		
5	Roxy	Robles		roxymrobles						Approve		View		
	Alex	Gay	Alex Gay	alex@ridewi								View		
0	Arthur	lonee	4 Jones 4	arthurlione		2			-	10	57	View		
0	William										ſ		_	
	Amanda	POI Libr	ary	ry										
	Cullen												_	
	Jason	Filter by Tag	POI Tags	By Na	ame		By Description							
	Kevin													
	Kevin												_	
0	William	Icon	Name		Tags			escription		URL				
	Zack	U ¥	Blue Sta			ougnnuts, Food, SW, Portiand Quality over quantity.				nttp://www.blues				
						SE, Parks, Portland Site of the infamous Ladd's 500.				https://www.portlandoregon.gov/				
			11	D. I	Desta and a		and so and a second sec	and the second proceeding to be			- h	-1		
h sel	ected membe		Horse Br	rass Pub	Restaurant,	Pub, SE, Po	rtland Tr	raditional English	oub in Portland.	http://www.horse	ebrass.com/	Ľ		
h sel	ected membe				Restaurant,	Pub, SE, Po	ortland Tr	raditional English (oub in Portland.	http://www.horse	ebrass.com/	К		
h sel	ected membe			ute library	Restaurant,	Pub, SE, Po	rtland Tr	raditional English	oub in Portland.	http://www.horse		∠ Export CSV	View archive	i routes
h sel	ected membe		Ro	ute library		Pub, SE, Po			oub in Portland.	http://www.horse			View archive	i routes
h sel	ected membe			ute library	Restaurant, by Name	Pub, SE, Po		by Location	oub in Portland.	http://www.horsi Any length				i routes
h sel	ected membe		Ro	ute library		Pub, SE, Po			pub in Portland.	•		↑, Export CSV		i routes
h sel	ected membe		Ro	ute library		Pub, SE, Po		by Location	Dist (mi)	•		↑, Export CSV Any elevation	on gain	d routes View
h sel	ected membe		Filter	Name	by Name Tags		Location	by Location	Dist (mi)	Any length Ele (ft)	Privacy	▲ Export CSV Any elevation Update	on gain	View
h sel	ected membe		Filter	ute library	by Name			by Location		Any length	•	Export CSV Any elevatio Update 08/25/2	d ()	
h sel	ected membe		Filter	Name Day 1; Alt. Gallo	by Name Tags Recreational, Colorado		Location Telluride Telluride	by Location	Dist (mi) 17.8	Any length Ele (ft) 3235	Privacy Manage	Export CSV Any elevation Update ers 08/25/2 ors 08/25/2	d 0 0 0 0 0	View
th sel	ected membe		Ro Filter	by tag Route tags Name Day 1: Alt. Gallo Day 1: Alt. Gon	by Name Tags Recreational, Colorad Recreational, Colorad		Location Telluride Telluride	n a, CO a, CO uuel County, CO	Dist (mi) 17.8 22.6	Any length Ele (ft) 3235 4960	Privacy Manage	Export CSV Any elevation Update ers 08/25/2 ers 08/25/2 ers 07/27/2	d 6 6 6 6 6 6 6 6 6 6 6 6 6 6 6 6 6 6 6	View View View
h sel	ected membe		Ro Filter	vy tag Route tags Name Day 1: Alt. Gallo Day 1: Alt. Gallo Day 1: Alt. Gallo Day 1: Alt. Hard	by Name Tags Recreational, Colorad Recreational, Colorad		Location Telluride Telluride San Migr	hy Location n e, CO e, CO usel County, CO e, CO	Dist (ml) 17.8 22.6 15.7	Any length Ele (ft) 3235 4960 4299	Privacy Manage Manage	Any elevation	an gain d io	View View View
h sel	ected membe		Ro Filter I	Ute library Roule tags Roule tags Day 1: Alt. Gallo Day 1: Alt. Gan Day 1: Alt. Hard Day 1: Tride to	by Name Tags Recreational, Colorad Recreational, Colorad Recreational, Colorad		Location Telluride San Mig Telluride Hood Rh	hy Location n e, CO e, CO usel County, CO e, CO	Dist (ml) 17.8 22.6 15.7 12.6	Any length Ele (ft) 3235 4960 4299 2645	Privacy Manage Manage Manage	Leport CSV Any elevation Provide the second	an gain d io	View View View View View
h sel	ected membe		Ro Filter I	Name Day 1: Alt. Gallo Day 1: Alt. Gallo Day 1: Alt. Gallo Day 1: Alt. Hard Day 1: Tride to Day 2 - Hood Ri	by Name Tags Recreational, Colorad Recreational, Colorad Recreational, Colorad GoGRG Recreational, Colorad Colorad Recreational, Colorad		t Location Telluride San Migg Telluride Hood Rik Montros	hy Location n a, CO a, CO uel County, CO a, CO ver, OR	Dist (mi) 17.8 22.6 15.7 12.6 49.6	Any length 3235 4960 4299 2645 3657	Privacy Manage Manage Manage Manage	Export CSV Any elevatic Update res 08/25/2 res 07/27/2 res 08/25/2 res 07/27/2 res 07/27/2 res 07/27/2 res 07/27/2 res 07/27/2 res 08/25/2 res 07/27/2 res 08/25/2 res 08	an gain a d a co a c	View View View View View View View
h sel	ected membe		Ro Filter 1	Route tage Route tage Route tage Day 1: Alt. Gallo Day 1: Alt. Gallo Day 1: Alt. Gallo Day 1: Alt. Hard Day 2: Alt. Rim T Day 2: Alt. Rim T Day 2: Alt. Rim T	by Name Tags Recreational, Colorad		Location Telluride San Migu Telluride Hood Riv Montros Montros	n x, CO x, C	Diat (mi) 17.8 22.6 15.7 12.6 49.6 37.2 13.7 13.7 15.6	Any length Ele (#) 3235 4960 4299 2645 3657 4350 1270 1270	Privacy Manage Manage Manage Manage Manage Manage Manage	Leport CSV Any elevatio Update 08/25/2 rrs 07/27/2 rrs 08/25/2 rrs	an gain d co	View View View View View View View View
h sel	ected membe		Ro Filter	Name Route tags Route tags Name Day 1: Alt: Gallo Day 1: Alt. Gallo Day 1: Alt. Gallo Day 1: Alt. Gallo Day 2: Alt. Rim T	by Name Tags Recreational, Colorad		t Location Telluride San Mig Hood Rh Montros Montros San Mig	n s, CO s, CO wer, OR se County, CO se County, CO se County, CO se County, CO usel County, CO	Dist (mi) 17.8 22.6 15.7 12.6 49.6 37.2 13.7 15.6 26.4	Any length 3235 4990 4299 2645 3657 4350 1270 11729 1375	Privacy Manage Manage Manage Manage Manage Manage Manage Manage		an gain a () b () b () b () c (View View View View View View View View
h sel	ected membe		Ro Filter	by tag Route tage Route tage Day 1: Alt. Gallo Day 2: Alt. Gallo Day 3: Alt.	by Name Tags Recreational, Colorad		t Location Teiluride San Migi Tailuride Hood Ri Montros Montros San Migi San Migi San Migi	h by Location b, CO b, CO bell County, CO b, CO ver, OR ver, OR ver, OR ver, OR ver, OR ver, OR ver, OR ver, OC ver, O	Dist (mi) 17.8 22.6 15.7 12.6 49.6 37.2 13.7 15.6 26.4 26.4	Any length 3235 4990 4299 2645 4350 1270 1729 1375 1375	Privacy Manage Manage Manage Manage Manage Manage Manage Manage	L Export CSV Arry elevatil Update vrs 0.09/25/2 rrs 0.09/25/2	angala d 0 6 0 6 0 6 0 6 0 6 0 6 0 6 0 6 0 6 0 6	View View View View View View View View
h sel	ected membe		Ro Filter	ey tag Roule tags Roule tags Day 1: Alt Gallo Day 1: Alt Gallo Day 1: Alt Gallo Day 1: Alt Gallo Day 1: Alt Hard Day 1: Alt Hord Day 2: Alt Rim T Day 2: Alt Rim T Day 2: Alt Rim T Day 2: Alt Dirat Day 2: Li D Hut t Day 2: Mary T. Dirat Day 2: Alt Hut t Day 3: Anarytill	by Name Tags Recreational, Colorad		t Location Telluride San Mig Telluride San Mig Montros San Mig San Mig Kilckitat	hy Location A, CO A, CO Lef County, CO A, CO Lef County, CO Lef County, CO Lef County, CO Lef County, CO Lef County, CO Lef County, CO	Dist (mi) 17.8 22.6 15.7 12.6 49.6 37.2 13.7 15.6 26.4 26.4 26.4 73.1	Any length 3235 4960 4299 2645 3657 4350 1220 1729 1729 1375 1375 6269	Privacy Manage Manage Manage Manage Manage Manage Manage Manage Manage		an gain a	View View View View View View View View
h sel	ected membr		Ro Filter	by tag Route tage Route tage Day 1: Alt. Gallo Day 2: Alt. Gallo Day 3: Alt.	by Name Tags Recreational, Colorad		t Location Telluride San Mig Telluride Hood Ri Montros San Mig San Mig San Mig San Mig San Mig	h by Location b, CO b, CO bell County, CO b, CO ver, OR ver, OR ver, OR ver, OR ver, OR ver, OR ver, OR ver, OC ver, O	Dist (mi) 17.8 22.6 15.7 12.6 49.6 37.2 13.7 15.6 26.4 26.4	Any length 3235 4990 4299 2645 4350 1270 1729 1375 1375	Privacy Manage Manage Manage Manage Manage Manage Manage Manage	Lexport CSV Any elevation Any elevation Vupdate res 08/25/2 res 07/26/2 res 07/26/2 res 07/26/2 res 07/26/2 res 07/26/2 res 07/27/2 res 08/25/2 res 07/27/2 res 08/25/2 res 09/10/ res 08/25/2	an gain a descriptions b a d	View View View View View View View View

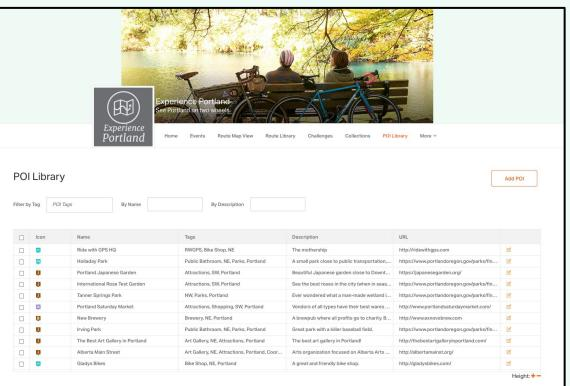
Point of Interest Library

Store all of your area's bicycle friendly businesses and services.

Place POI on routes in bulk.

Apply POI to embedded maps by category.

Edit POI in library to update on routes and on embeds automatically.



With selected POI: delete set tags add to routes remove from routes combine

Robust map embeds

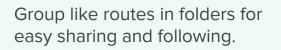
Overlay routes and points of interest on an interactive map on your website.

Keep website visitors on your website with customized route links. Or link to the route on ridewithgps.com.

Download PDF map and cue sheets directly from the embed.

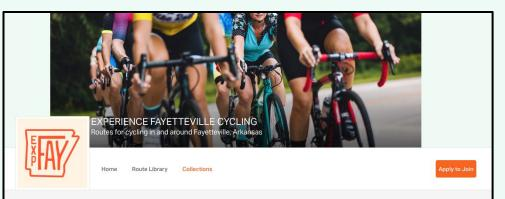


Collections



Place your paved, gravel, family friendly, MTB routes into different Collections.

Users can follow Collections to bookmark all routes on their account. Collections and their routes are updated automatically.



COLLECTIONS · EXPERIENCE FAYETTEVILLE CYCLING



Gravel Adventures from Fayet... 624.5 mi 39,965 ft 19 By EXPERIENCE items FAYETTEVILLE CYCLING



 Bits
 Road Cycling in Fayetteville

 531.7 mi
 26,897 ft

 11
 By EXPERIENCE

 items
 FAYETTEVILLE CYCLING



 Friendly in Fayetteville

 94 mi
 3,598 ft

 9
 By EXPERIENCE

 items
 FAYETTEVILLE CYCLING

all the cycle

 CycleRap Pilot Project

 48.4 mi
 2,251 ft

 17
 By EXPERIENCE

 items
 FAYETTEVILLE CYCLING



 Fayetteville Mountain Biking

 29.1 mi
 2,875 ft

 3
 By EXPERIENCE

 items
 FAYETTEVILLE CYCLING



 Fayetteville Dual Sport Adent...

 554.2 mi
 37,035 ft

 3
 By EXPERIENCE

 items
 FAYETTEVILLE CYCLING

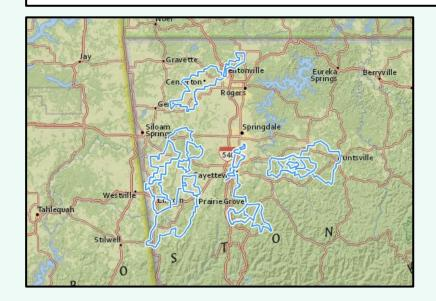
Ambassador program

Submit your best routes to Ride with GPS to be highlighted as the top result on our find pages and appear on the Ambassador Global directory.

ExpFay_Uptown Funk_Urban



From Veterans Memorial Park - enjoy a family-friendly loop along sections of Fayetteville's paved... more





at your disposal.

Key Pillars of Ride with GPS' Tourism Account

Develop	Grow	Market	Serve	Measure
Use Ride with GPS' route planner and route discovery tools to develop your area's selection of routes.	Show off your area's best routes and cycle amenities using embeds on your website.	Let Ride with GPS highlight your own routes using the Ambassador Program.	Provide your area visitors the means to confidently navigate routes.	Leverage route popularity tools and rider reviews to track effectiveness and route quality.
The world's best library of routes is				



Who is using Ride with GPS?



What are people saying

Ride with GPS allows the Waterfront Regeneration Trust to incorporate **new and unsigned routes** into our events. – Marlaine Kohler, Executive Director, Waterfront Regeneration Trust

For Experience Fayetteville, our Ride With GPS tourism account **provides us with quality tools for route development while extending Premium Features to cycling tourists** that select Fayetteville, Arkansas as a cycling destination. Ride With GPS allows us to showcase authentic cycling experiences across multiple cycling disciplines – **while highlighting some of our favorite off-the-bike activities with Points of Interest.**

- Brannon Pack, Director of Cycling Tourism, Experience Fayetteville

The Oregon Scenic Bikeways program has benefited so much from the solutions that Ride with GPS provides. Without it, we wouldn't be able to keep up with the changing needs of riders throughout the state. **The Points of Interest help riders feel more safe and secure about the routes, but it also allows us to include historical and geographical information within them.** Adding photos to the routes adds another level of details for those that are exploring new regions within the state. – Clint Culpepper, Program Manager, Cycle Oregon

What are people saying

"Ride with GPS has given our tourism a big boost with the ability to provide custom route maps on our website. We were delighted by the ability to add points of interest, cue sheets, and other details to our maps that allow our visitors to safely find their next adventure in McMinnville. The ideas and helpfulness we received from the Ride with GPS team as we set it all up was incredible - they made it so easy to turn our goals into reality to better serve cyclists visiting the heart of Oregon wine country."

Kitri McGuire | Marketing Manager

Visit McMinnville

Who else is using Ride with GPS?

Cycling Clubs to allow all of their members to have easy access to all of the club's routes.

Cycling Events to offer all participants the ability to download and navigate the event's routes offline.

Tour Operators allowing their guests to view and use their itineraries for self-guided tours.

Riders just like you.

Millions of individuals recording rides, creating and sharing routes, and getting inspired to go on better rides more often.

Cost of Tourism Account

- Tourism Account Standard
 - \$499 annually
 - No limit on number of members, route managers, routes, points of interest, maps embeds.
- Tourism Account Plus
 - \$999 annually
 - Includes same features as Standard
 - Adds option for consultancy help beyond normal support depending on the account's needs like:
 - Bulk Point of Interest upload
 - Route creation/transcription
 - Bulk upload routes
 - Ambassador route creation



Giving back to the League of American Bicyclists



Give your community and visitors all in one access to the best cycling experiences in your area while supporting bike advocacy and infrastructure.

Through a partnership with The League, Ride with GPS will donate 20% of your purchase to the League of American Bicyclists when you sign up, and each additional year you renew your Tourism Account.



Alex Gay Relationship Manager alex@ridewithgps.com

Amtrak-Bike Task Force

Making Train+ Bike trips easier

- Join us for a webinar:
- https://bikeleague.org/events/webinars/ Read more:
 - https://bikeleague.org/take-action/policyadvocacy/on-the-issues/bikes-amtrak/

Have you taken your bike on Amtrak?

- Let us know how it went
 - https://www.surveymonkey.com/r/VXK5RNN







JOIN THE **LEAGUE** OF **AMERICAN BICYCLISTS** TOGETHER, LET'S BUILD THE MOVEMENT FOR SAFER STREETS!

